LAWA

Explore Data / Hawke's Bay region / Catchment health / Karamu stream

Karamū Stream Te manga wai o Karamū

Hot spot accelerate project 8.7 km

Karamū Stream is a gently flowing waterway with areas of public reserve. It takes water from as far as Pekapeka wetland and Bridge Pa before flowing by Havelock North to merge with the Raupare Stream and become the Clive River near Whakatū in Hastings.



Excluding conservation and urban land 75km²

Area with data reported in LAWA (75% of productive land) 50km²

Catchment type What are the main influences on water flows in your catchment?

Priority issues Find out what the main priorities are in this catchment

Know your catchment

How you can help

Action data Look at sustainable land use

Bacteria

Lorem ipsum dolor sit amet, consectetur adipiscing elit, sed do eiusmod tempor incididunt ut labore et

actions taken between 2020 to 2025 **Achievements**

Wet climate

Sediment

Volcanic soils

Action data 2020 to 2050


dolore magna aliqua. Ut enim ad minim veniam, quis nostrud exercitation.

Key achievements over time frame

- Soil conservation 500 hectares of soil conservation measures were implemented
- Planting/fencing 10 kilometres of riparian margins were planted Wetland management
- Incididunt ut labore et dolore magna aliqua. Ut enim ad minim veniam, quis nostrud.
- 60% of grazed land has excluded stock from waterways – compared to 40% in 2020
- Group B stock wintering practices are being used on 20km2 - compared to 2km2 in 2020 ■ Group C low tillage practices are being used

on 10km2 - all introduced since 2020

Graphics to be developed



data for this site

View water quality

wisi rutrum in nec luctus, tristique dictum cras faucibus, est lacinia.

Can I trust this data?

Tellus faucibus. Erat pellentesque diam, vel

View site

history duration, five and ten year timescales

are available:

Showing ten year trend

Water quality data for this site

This dashboard shows information on the data collected by the regional councils for water quality indicators, analysed as state and trend.

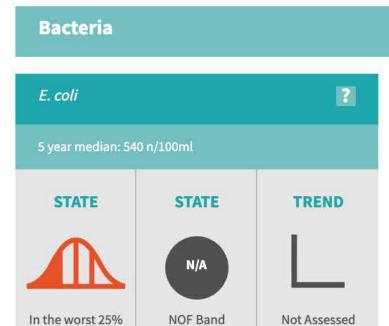
State ? Trend 🚹 State shows how the <u>median</u> of samples from Trend shows how the quality of water is this site compares to other sites. changing over time. Depending on the sampling

This site is a **Lowland Rural site**. Currently showing the state of this site compared to:

All sites in New Zealand

The state is also represented by comparison to the National Objectives Framework (NOF) in

the <u>National Policy Statement for Freshwater</u> Management 2014 for some indicators.





of like sites

Clarity

Black disc

TREND In the best 50% Not Assessed of like sites

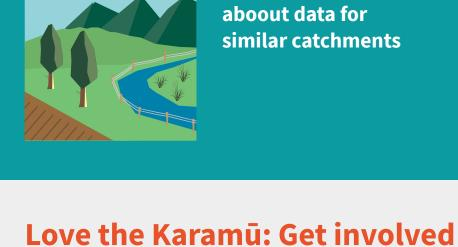
?

Turbidity

5 year median: 1.835 NTU



?



Want to know more

similar catchments

aboout data for

faucibus, est lacinia. **Button two**

Tellus faucibus. Erat pellentesque diam, vel

wisi rutrum in nec luctus, tristique dictum cras







doing good ■ Plant Thru Winter 2018

Hawke's Bay Regional Council runs a winter planting programme, with up to 10 major planting events planned this year. Community

planting days are listed on the <u>HBRC website</u> under the 'Join it' tag. Pukahu Project Help with Forest & Bird's creation of a 7ha native

sanctuary along the banks of the Awanui and

Irongate streams at their confluence in Pukahu: www.forestandbird.org.nz/branches/hastingshavelock-north Marae

enhancement work in other locations. **TANK Plan** Have input into the TANK Plan for managing the

Tutaekuri, Ahuriri, Ngaruroro and Karamū catchments, which will be up for public

consultation and feedback in July/August:

hbrc.govt.nz, under 'Projects'.

Speak with your marae – many are actively working with HBRC and DOC on enhancement projects adjacent to marae or supporting

Baybuzz

Article hesading

Article hesading

healthy and functioning biodiversity.. magazine

Hawke's Bay

It also supports our priority for a

It also supports our priority for a

It also supports our priority for a


healthy and functioning biodiversity...

Regional Council



Article hesading

healthy and functioning biodiversity.. Hawke's Bay **Regional Council**



Upcoming events.

Latest news and stories Toxic algae in Waipoua River

Hutt Valley water quality report "generally good" Published 30 Jun 2016

Wairarapa water quality report "generally good" Published 30 Jun 2016

Submit an event



Submit a story

Published 19 Dec 2016

Hawkes Bay Regional Council Click for more info

Follow us CONTACT **EXPLORE DATA** Website or general enquiries: Air Quality info@lawa.org.nz Can I Swim Here?

> Coastal Water Quality Lakes Rivers **Water Quantity** LEARN

National Environmental Monitoring

Factsheets Standards Glossary of Terms

© Copyright LAWA | Privacy | Terms | Site Map

REGIONAL COUNCIL

For enquiries about monitoring or

River of the Month **News and Stories** Events

GET INVOLVED

Report an observation

About the LAWA Project

ABOUT

sites, please contact the relevant council directly. For council details see About LAWA.

Find another site